

North Village Secondary Plan

& Integrated Municipal Class Environmental Assessment













Land Acknowledgement

The Municipality of Clarington is situated within the traditional and treaty territory of the Mississaugas and Chippewas of the Anishinabeg known today as the Williams Treaties First Nations.

Our work on these lands acknowledges their resilience and their longstanding contributions to the area now known as the Municipality of Clarington.











- **1** Introductions & Overview
- **2** Vision & Guiding Principles
- **3** Baseline Parameters
- **4** Alternative Land Use Plans
- **5** Evaluation of the Land Use Plans
- 6 RR17 EA Update
- **7** Discussion & Next Steps









Introductions & Overview













Introductions

Clarington



Mark Jull Senior Planner Community Planning & Design

The Municipality



Lisa Backus **Acting Manager** Community Planning & Design

The Consultant Team



Karen Richardson

Manager

Development Engineering



SvN Architects + Planners

Urban Planning, Urban Design, Engagement Consultant Team Lead



Shonda Wang Principal MSc. BSW. MCIP. RPP **Project Director**



Michael Matthys Associate MSc.Pl, B.A Senior Planner



Kelly Graham Senior Planner MPI, BA, RPP Project Manager



Kim Behrouzian Planner MLA, BURPI, RPP Urban Designer





AECOM

Transportation Planning, Servicing, Integrated EA, Archaeology, Heritage, Agricultural Impact, Retail Market Impact



Urbanism by Design

Urban Design



Sustainability









Who is in the "room"?











Poll - Who is in the "room"?

1. What is your relationship to Newcastle?

- a) Resident
- b) Visitor to Newcastle
- c) Business owner
- d) Worker
- e) Interested citizen

2. Why did you make time in your day to join the public meeting this evening?

- a) I am curious about the new neighbourhood
- b) I am interested in housing options in the new neighbourhood b) No
- c) I am curious about the changes to Regional Road 17
- d) I am interested in a new Neighbourhood Centre
- e) Other

3. What do you like most about Newcastle?

a) The main street b) Proximity to local farms c) Community feel d) Trails, parks, and waterfront e) Walkable streets

4. Have you attended any of the Public Information Sessions about this Study?

a) Yes

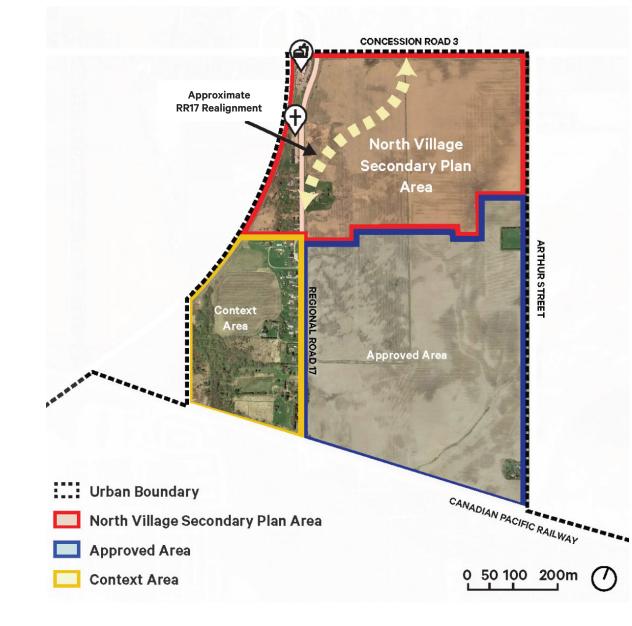








About the Project



Background

A Secondary Plan will guide the development of a new neighbourhood.

- The project is guided by the following Council priorities:
 - Sustainability and Climate Change
 - Affordable Housing
 - Urban Design
 - Community Engagement
- The project will be carried out in accordance with the *Planning* Act and Municipal Class Environmental Assessment Process (MCEA) under the Environmental Assessment Act for new infrastructure including roads, transit, water, and sewers.







What are we doing?

Secondary Plan

- » The Clarington Official Plan contains policies for managing municipal-wide growth.
- » A Secondary Plan contains policies for a specific area.
- » The framework may consist of the following elements:
 - » land use and built form, roads and infrastructure, parks, community facilities, cultural and natural heritage, sustainability.
- » The final Secondary Plan will also be accompanied by an implementing Zoning By-Law, as well as Urban Design and Sustainability Guidelines.







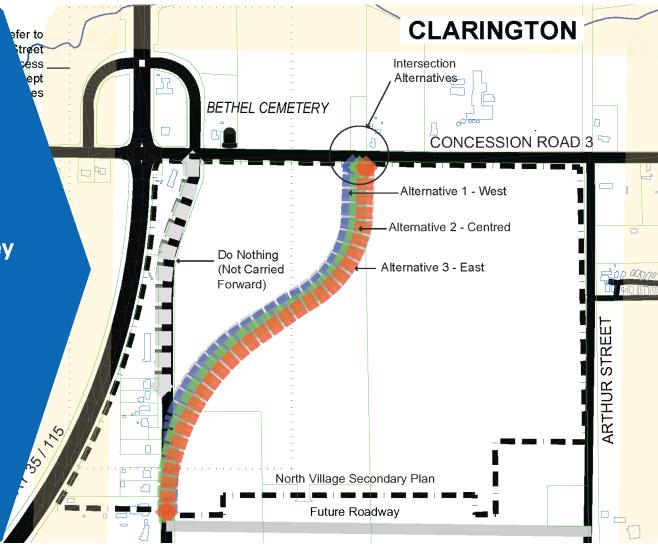




What are we doing?

Environmental Assessment

- The Municipal Class Environmental Assessment (MCEA) is a process for evaluating options for new infrastructure, including roads, transit, water, and sewers to support the new residents in the Secondary Plan Area.
- » The re-alignment of Regional Road 17 (North Street) is a key consideration to increase the separation between Regional Road 17 intersection with Conc. 3 and Highway 35/115 and in order to accommodate the anticipated traffic volumes and improve safety.











What we heard (so far)

Key messages that emerged through the public and stakeholder engagement so far include:

- » We like to walk around the community and on nearby trails and are concerned about pedestrian safety on Regional Road 17.
- » We could use some seniors housing as well as starter homes for young families.
- Newcastle needs more amenities and services for people at various stages of life - a daycare, or seniors drop-in centre would be great.
- » We like the rural character, it is what makes Newcastle special.









Project Timeline

Phase 1		Phase 2		Phase 3				
Initial Public Input + Technical Analysis		Evaluation Criteria + Alternative Land Use Plans		En	Emerging Land Use Plan		Draf +	
							O Public	Meeting
20	21		:	2022				
F	all	Winter	Spr	ng	Summ	ner	Fall	Winte
Milestones completed prior to fall 2021: Steering Committee #1, 2, 3 & 4 Public Information Centre #1 & 2	Public Information Centre 2 November 18th			Public Information Centre 3 June 8th				Public Info Centre 4 (F Date TBD
			W	e are here	;			



Phase 4 aft Secondary Plan F Zoning By-Law Stakeholder Meeting 2023 Spring ter formation (RR17 EA)

Statutory Public Meeting Date TBD







Why are we here today?

Public Information Centre #3 is focused on the following new updates:



NOTE: Feedback from PIC #3 combined with the Evalution results will inform an Emerging Land Use Plan.











Vision & Guiding Principles





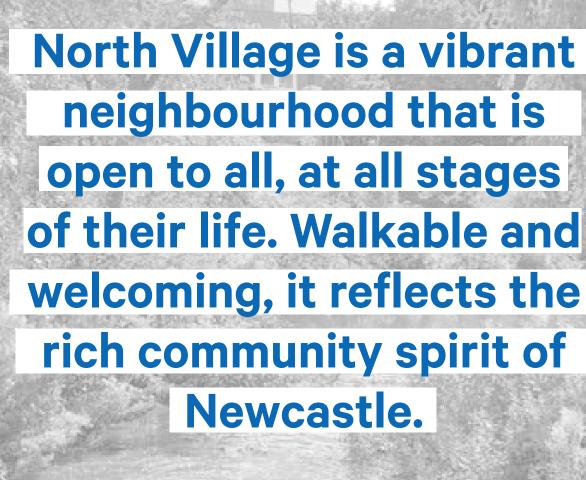




















Guiding Principles

As the North Village Secondary Plan is prepared and implemented the following principles will guide decision-making:



A Liveable Neighbourhood



A Connected Neighbourhood



A Beautiful and Inviting Neighbourhood



A Unique Newcastle Neighbourhood





A Resilient Neighbourhood







Baseline Parameters





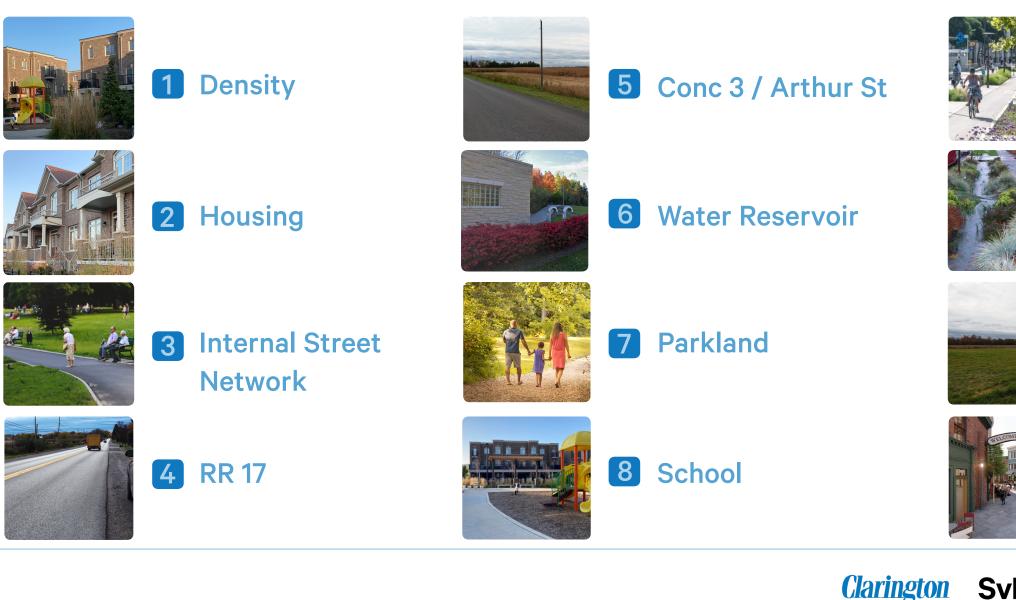






Baseline Parameters

The Baseline Parameters are minimum requirements from the Official Plan that all proposed land use alternatives must achieve. The categories include:





SVN BIE

10

9

Active Transportation

Sustainability

11 Context Area

12 Neighbourhood Centre







Alternative Land Use Plans

LIVE POLL QUESTIONS













Assumptions

The Land Use Plan Alternatives share several basic assumptions in common, such as area for the school, water reservoir, and street connections to the approved subdivision to the south, among others.

These include:

- Water Reservoir: 2.36 ha
- School: minimum 2.5 ha (subject to School Board)
- Highway Commercial (existing McDonald's): 0.76 ha
- Mixed Use (Neighbourhood Centre): Assume 35,000 sf (3,251 sm) GFA feasible in a main street format, other lands to be developed as residential or complementary institutional/public uses
- Regional Road 17 Realignment subject to the Integrated Class Environmental Assessment Study (*underway*)
- Street network in the Approved Area to the south

NOTE







Three Land Use Alternatives



Land Uses

- Low Density Residential Low Density Residential + Medium Density Residential Parks
- Neighbourhood Centre Mixed Use Highway Commercial
- 🚮 School







Land Use Alternative 1

Green Corridors + Community Courtyards



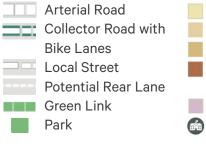
Boundaries

Project Area

Existing Context

Existing Building Existing Building of Cultural Significance

Public Realm



Land Uses

Low Density Residential Low Density Residential + Medium Density Residential Neighbourhood Centre Mixed Use Highway Commercial School



1 Engage RR17 and surrounding boundary roads



Main roads as green corridors





(4) Small-scale, central, commercial main street and "heart"



③ Distribute and link smaller parks to create "community courtyards"



(5) Design central park as community destination and anchor to the main street

Poll - Land Use Alternative 1

1. What is your favourite design feature?

- a) Engage and beautify RR17
- b) Main roads as green corridors
- c) Distribute and link smaller parks to create "community courtyards"
- d) Small-scale, central, commercial main street and "heart"
- e) Central park as community destination and anchor to the main street

f) Other

2. Do you like the location of the school?

- a) Yes, I like the location
- b) No, I prefer the location be elsewhere
- c) I am not sure









Land Use Alternative 2

Four Corners + Green Corridors







2 Create a prominent "four corners" neighbourhood centre





(4) Maximize density around the neighbourhood centre and school

Existing Building Existing Building of Cultural Significance



Mixed Use Highway Commercial



3 Locate school as key civic feature

(5) Highway buffer zone

Poll - Land Use Alternative 2

1. What is your favourite design feature?

- a) Animate and enliven RR17
- b) Prominent "four corners" neighbourhood centre
- c) Locate school as key civic feature
- d) Maximize density around the neighbourhood centre and school
- e) Highway buffer zone
- f) Other

2. Would you like to see the medium density residential clustered or more evenly distributed throughout the plan area?

- a) I like it clustered together
- b) I would like to see it more distributed
- c) I am not sure

Land Use Alternative 3

Neighbourhood Centre + Promenade





1 Elongate parks to create "green fingers" and maximize access



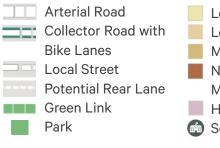
Integrate the neighbourhood centre and park to create a unique promenade



Make the school a focal point of the community with a prominent location

Existing Context

Existing Building Existing Building of Cultural Significance



Low Density Residential Low Density Residential + Medium Density Residential Neighbourhood Centre Mixed Use Highway Commercial School



(3) Maximize density around open spaces and neighbourhood centre



(5) Engage RR17 and surrounding boundary roads

Poll - Land Use Alternative 3

1. What is your favourite design feature?

a) Elongate parks to create "green fingers" and maximize access

b) Integrate the neighbourhood centre and park to create a unique promenade

c) Maximize density around open spaces and neighbouhood centre

- d) Locate school as view terminus of linear neighbourhood centre and promenade
- e) Engage RR17 and surrounding boundary roads

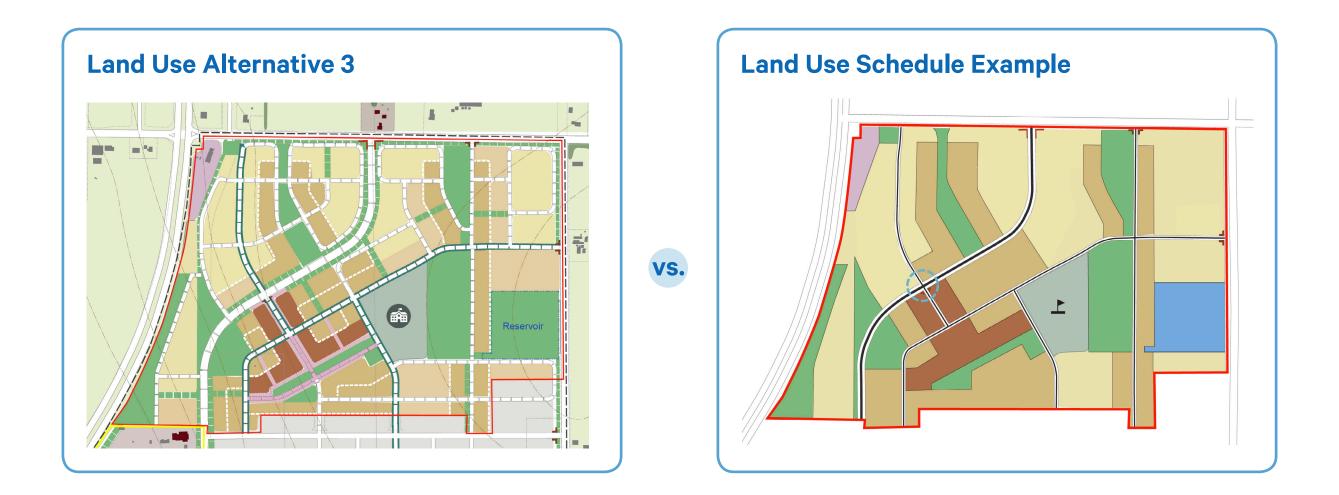
f) Other

2. Do you like the location of the Neighbourhood Centre?

a) Yes, I like the location close to the park and schoolb) No, I prefer a centrally located commercial main street and "heart"c) No, I prefer a prominent "four corners" intersection along RR17d) I am not sure

Level of Detail

Alternatives show a greater level of detail than the land use schedule









Evaluation of the Land Use Plans





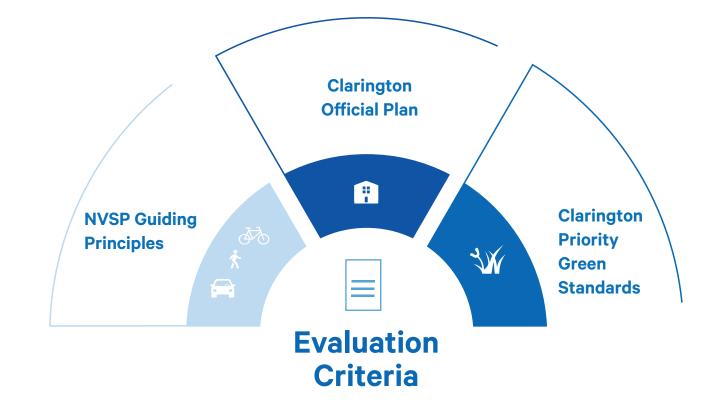






The Evaluation Criteria have been used to evaluate the three alternative land use plans for North Village. The Criteria are not being used to select a single plan, but rather to select the best features form each to create an Emerging Plan.

- Rooted in the NVSP Guiding Principles, the Clarington OP, and the Clarington Priority Green Standards for Secondary Plans
- The Alternative that best achieves the objective is assigned a score of 3, the second best performing Alternative is assigned a score of 2, and the least well performing Alternative is assigned a score of 1 for that objective









Guiding Principle	Summary of Indicators	Sui	nmary of Evaluation Re	sults
Image: A state of the state	The indicators considered the minimum residential densities, mix of housing types, number of employment opportunities, and mitigating conflicts with agricultural opreations.	 typologies Alternative 1, similate balanced way three medium density the medium density the Alternative 2 concerns detached units in a detached units in a Alternatives have a jobs Alternative 3 proving with agricultural an edge with the balanced way three an edge with the balanced with agricultural an edge with the balanced with agricultural an edge with the balanced with agricultural an edge with the balanced way three an edge way	distributes a mix of dens ar to Alternative 3, distrib oughout the neighbourk an Alternative 3 entrates medium density one large cluster in the ce equal potential to yield a ides the most strategies operation with linear gree oundary road, reducing the mity to agriculatural area	and and simi s to r en sp he nu
	Subtotal	Alternative 1	Alternative 2	
	Subtotal	4	4	



and building

es density in a

d, though it has less

d other nonre of the plan area

nilar number of

mitigate conflct

spaces that share number of homes

Alternative 3







Guiding Principle	Summary of Indicators	Sur	nmary of Evaluation Re	sults
Connected	The indicators measured the walkability, the number of pedestrian connections to arterial roads, the variety of circulation options, and the connectivity of the cycling network.	 Walking distance Alternative 1 has the therefore performs Alternative 3 has the greatest amount of All of the Alternative 	neighbourhood ameniti of the most people are shortest average bloc slightly better for walks are highest intersection f connectivity and variety ves provide an equal num inected cycling routes	ck ler ability dens / of tra
	Subtotal	Alternative 1	Alternative 2	
	Subtotal	7	9	



within a short

ength and ity

isity, providing the travel Alternatives

of homes within

Alternative 3







Guiding Principle	Summary of Indicators	Sun	nmary of Evaluation Res	sults
OutputBeautiful	The indicators measure the number of views to important landmarks and natural features, the percentage of roads with building frontages, the distribution of parks, and the amount of parkland and open space.	300 unitsAlternative 2 provide surrounding landment	ded the greatest propor des the greatest numbe arks and natural features ves provide a good distri to residents	r of v
	Subtotal	Alternative 1	Alternative 2	
		6	5	



n of parkland /

views to

tion of parks for

Alternative 3







Guiding Principle	Summary of Indicators	Sum	mary of Evaluation Results
OOO<	The indicators measure the percentage of residential homes within walking distance of the Neighbourhood Centre, and the number of visual connections to destinations and amenities.	 because of the cond Regardless, the who which means that the minute walk of the Alternative 1 provide 	es the greatest number of v he neighbourhood centre b
	Subtotal	Alternative 1	Alternative 2

2

4

this indicator ty around the NC. 0 metres across, will be within a 5

visual/spatial because of the

Alternative 3



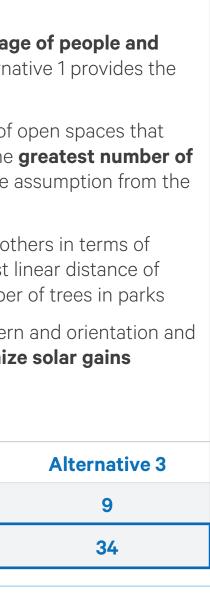




Guiding Principle	Summary of Indicators	Su	mmary of Evaluation Resu	ilt
NoResilient	<text></text>	 jobs within walking greatest proportion Alternative 3 has a sintersect with natures in park space City of Toronto Alternative 2 perfor street tree canopy public streets. Howe All of the Alternative 	es provide a high percent g distance to transit , Alter slightly greater proportion of ural drainage areas , and the es based on an average tree ms slightly better than the because it has the greates ever, it has the lowest numb es follow a similar grid patter same potential to maxim	of o
	Subtotal	Alternative 1	Alternative 2	
	Subtotal	8	6	
	Total	29	26	



lts









Regional Road 17 Environmental Assessment







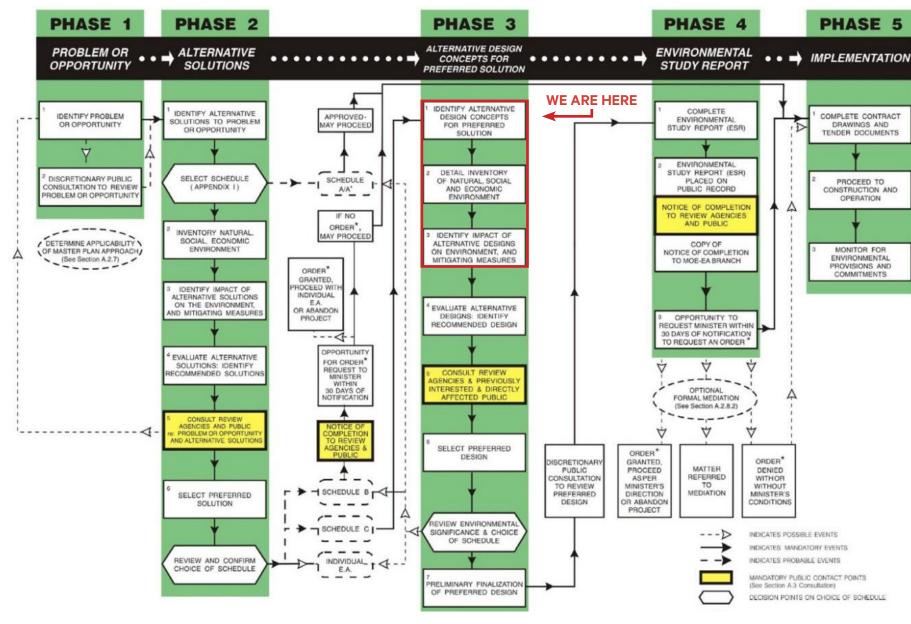








Regional Road 17 MCEA











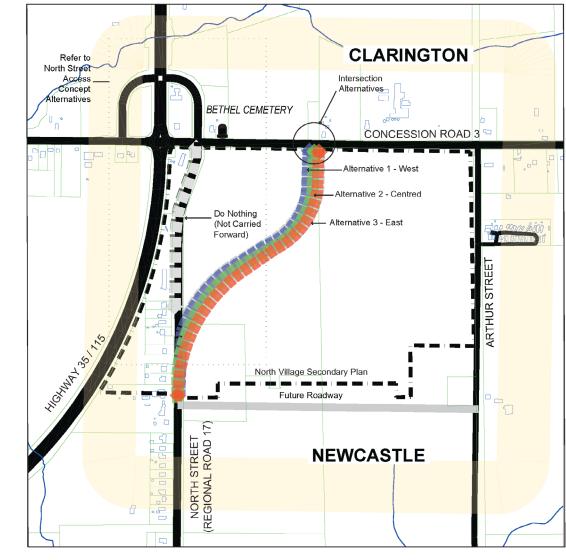


Alignment Alternatives

- The final Alignment Alternative will be reflected in the Land Use Plan schedule. The following options are being considered:
 - Alternative 1: West
 - Alternative 2: Centered
 - Alternative 3: East
- The intersection of the realigned Regional Road 17 and Concession Road 3 will be offset 300 metres east of the existing intersection, as required by MTO.
- Concession Road 3 connectivity alternatives will also be studied.

For detailed illustrations of the 3 alternatives please visit the project website at www.clarington.net/NorthVillage

North Street Alternatives are also being considered as part of the Land Use Plans to ensure that existing residents, businesses, and community institutions will continue to have access to the surrounding road network.



Municipality of Clarigton Integrated Environmental Assessment Study **Regional Road 17 Broad Band Corridor Alternatives** Study Area 🛰 🛔 North Village Secondary Plan Area Building Lot Lines

Natercourse





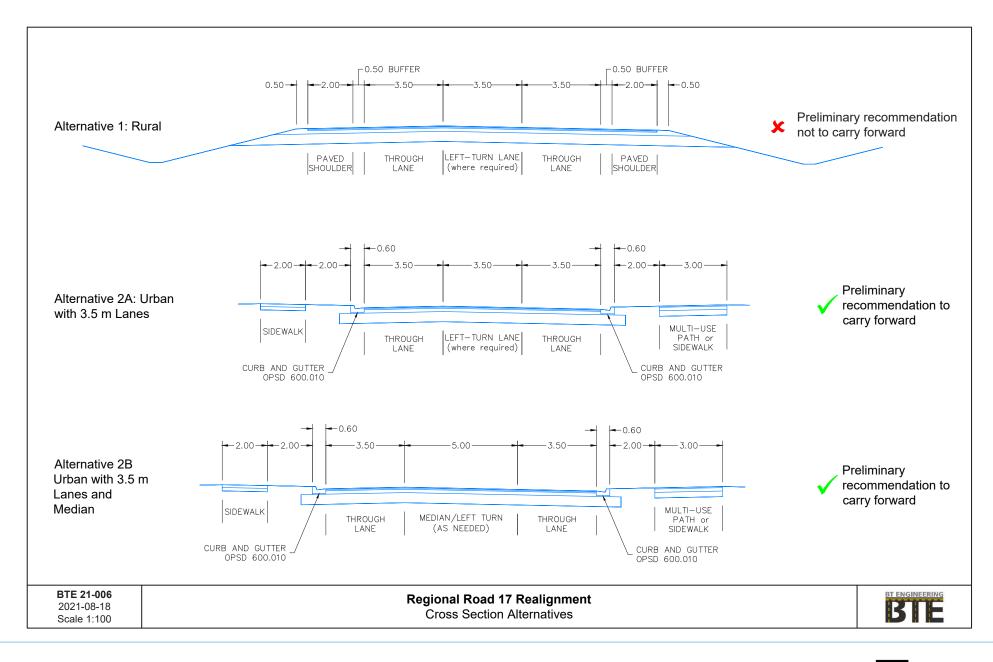






Cross Section Alternatives

- The study will consider **three** cross section alternatives which all include 3 lanes of traffic (two through lanes and one left-turn lane).
- Two alternatives include sidewalks and a multi-use path.



Clarington

SvN

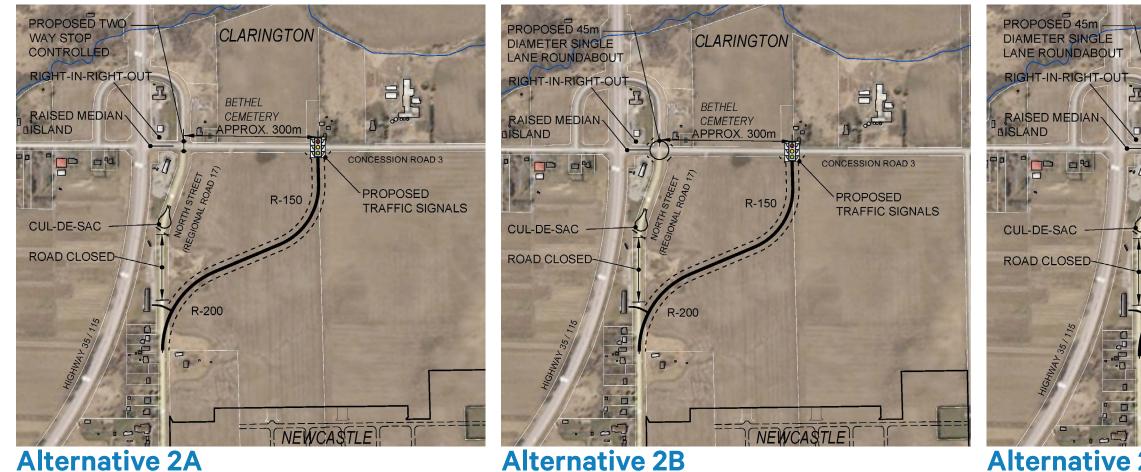
RIF





footprint

Alternative Details



Realigned North Street with Signals

39

Realigned North Street with Signals

Alternative 2C Realigned North Street with Roundabout

SVN BIE

Clarington

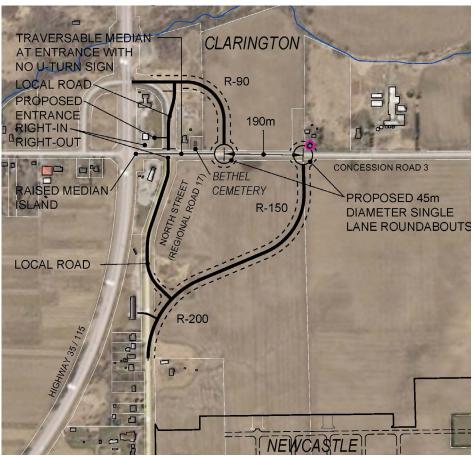








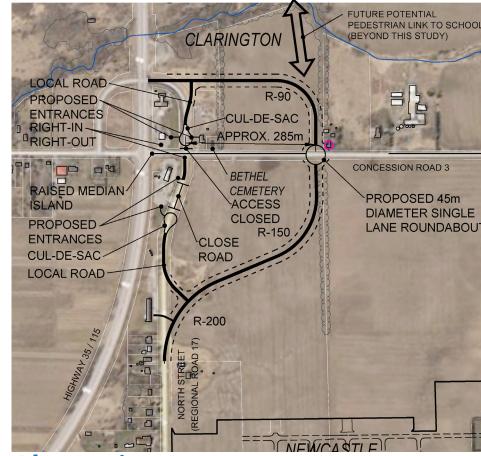
Alternative Details



Alternative 3

40

Realigned North Street and reconfiguration of on-ramp



Alternative 4

Realigned North Street and reconfiguration of on-ramp

Clarington



SvN BIE





Poll - Alternatives

1. Would you prefer traffic lights or roundabouts at RR17 and Concession Road 3?

- a) I prefer traffic lights and zebra crossings at the intersection
- b) I prefer roundabouts at the intersection
- c) I am not sure

2. Do you like the proposed changes to business access?

- a) Yes, I like the proposed changes
- b) No, I do not like the proposed changes
- c) I am not sure

3. Do you want to see addtional roads or a reconfiguration of existing Concession Road 3?

- a) I prefer additional new roads
- b) I prefer a reconfiguration of existing Concession Road 3
- c) I am not sure









Next Steps













Engagement Summary Report	 •
Phase 2 Summary Report	 •

Reports to be published on the project-specific webpage on the Municipality of Clarington's website: clarington.net/northvillage



July July







Upcoming Meetings

Phase	1		Phase 2	F	Phase 3	
Initial Public Input + Technical Analysis			Evaluation Criteria + Alternative Land Use Plans		Emerging Land Use Plan	
	2021		2022		O Public	Meeting
	Fall	Winter	Spring	Summer	Fall	Winte
Milestones completed prior to fall 2021: Steering Committee #1, 2, 3 & 4 Public Information Centre #1 & 2	Public Informa Centre Novemb	2	Public Informa Centre June 8th	3		Public Info Centre 4 (F Date TBD



Phase 4 aft Secondary Plan - Zoning By-Law Stakeholder Meeting 2023 Spring ter formation (RR17 EA)

Statutory Public Meeting Date TBD



















THANK YOU

http://www.clarington.net/NorthVillage

northvillage@clarington.net







