



Urban Centre and Major Transit Station Area Secondary Plan

Dillon Consulting Limited

Public Information Centre #3 Virtual Meeting

October 1, 2020 7pm – 8:30pm

Tonight's Agenda

- Welcome and Introductions (7:00 7:05)
- Presentation (7:05 7:25)
- Q&A (7:25 7:40)
- BREAK 5 Minutes
- Breakout Activities (7:45 8:30)
- Wrap Up

Meeting Guide



Update on the project



Background and new material on preliminary concept plans



Please stay on mute

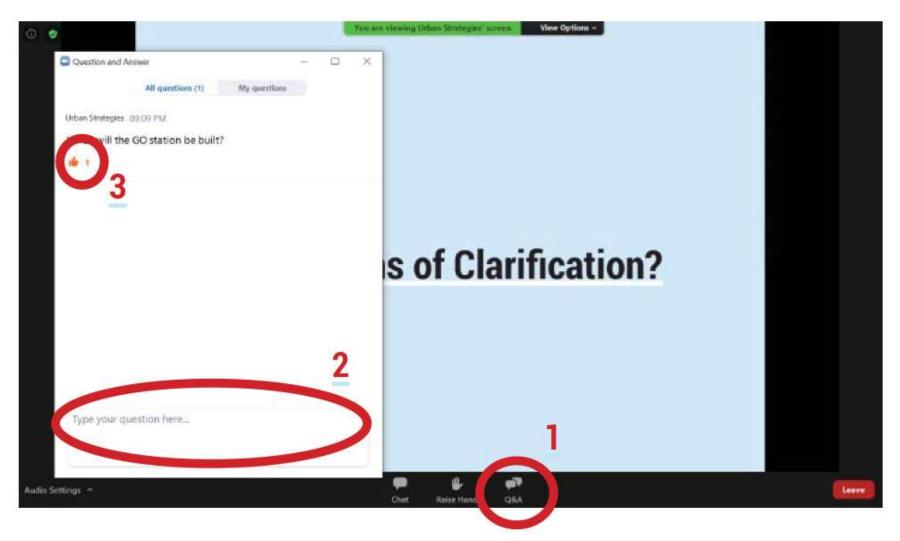


Q/A and Activity Session for a more focused discussion



Use the chat bar to ask questions

Clarifications and Questions?





Part 1

CONTEXT

Paddy Kennedy - Dillon Consulting Limited

Secondary Plan Area (126 hectares)



The Secondary Plan Update Process



Phase 1: My Bowmanville West



Phase 2:
A Vision for Bowmanville West



Phase 3:
A Plan for Bowmanville West

Project Launch & Existing Conditions Assessment Opportunities & Constraints Analysis, 3D model of Existing Conditions


Phase 1 Reporting & Development of Illustrated Summary Best Practices Review + 3D Model for Redevelopment Opportunities Phase 2 Reporting & Development of Illustrated Summary Draft Updated Plans and Zoning By-Law + Update 3D Model Finalize Updated Plans and Zoning By-Law

Phase 3 Reporting & Development of Illustrated Summary



Why are we updating the Secondary Plan?

Updated Clarington Official Plan



GO Train to Bowmanville



What is a Secondary Plan?

- A Secondary Plan provides detailed plans and policies beyond for a specific area
- Includes plans/policies for adoption into the Official Plan



1. Vision, Goals/Objectives

2. Land Use





3. Transportation

3. Urban Design





5. Implementation Tools

History and Policy Context




Future Mixed Use



Current Retail



GO Train

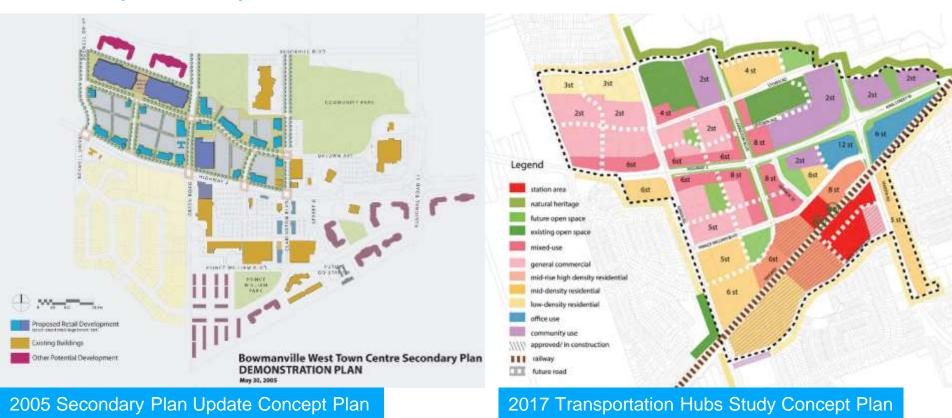


Secondary Plan Area (126 hectares)



Context for Bowmanville

History and Policy Context



There has been a considerable amount of work already completed on the future opportunities for transit oriented development in the Bowmanville West.

Illustrative Concept: 2021 – 2070 Forecast



Source: SyN Architects

Concept by others Not for development

Source: Analysis of the Proposed Lakeshore East GO Transit Rail Extension Alignment Options and Business Case Analysis by N. Barry Lyon Consultants

Illustrative Concept: 2021 – 2070 Forecast



Source: SvN Architects

Concept by others Not for development Source: Analysis of the Proposed Lakeshore East GO Transit Rail Extension Alignment Options and Business Case Analysis by N. Barry Lyon Consultants

Recent Development Context in Bowmanville West



Concept Plans showing possible development proposals near the future GO station



New Direction for Station Area Funding

- Metrolinx has shifted direction on the development of GO Stations:
 - o Partner with developers to integrate the Station into transit oriented development
 - Providing developers opportunities to build commercial and residential development
 with a significant attraction of a GO Station on site



What Does This Mean for Bowmanville West?


- Developers build the new station in exchange for transitoriented development rights
- Planned land use, density and height permissions are a major element for investment attraction
- Shift from focus on parking provision at Station



Major Transit Station Area in Bowmanville West

What Will it Look Like?

- High-rise development around the station;
- Diverse mix of land uses (including residential, major office and services)
- Multi-modal access in and around the station;
- Enhanced connections to local transit;
- Active transportation infrastructure (sidewalks, bike lanes, bicycle parking facilities).



GO Rail Update

- In February 2020, Metrolinx completed an update to its Initial Business Case analysis
- The Bowmanville location was selected as the best of several options for extending the GO Lakeshore East rail service to Clarington
- Metrolinx has advanced to the Preliminary Design Business Case stage of the process

Alignment Option 2 Bowmanville Rail Service Extension Initial Business Case Update



Housing Affordability and Sustainable Design

Incorporating a range of sustainable design elements, as well as planning for affordability are also municipal priorities for Bowmanville West









Next Steps for Bowmanville West

- Develop a concept plan that meets Provincial and Regional goals for growth.
- 2. Develop a concept that transitions to the existing neighbourhoods.
- Provide Clarington
 Council and the public
 with the policy tools that
 will support TOD and the
 GO Station.





Part 2

WHAT WE HAVE HEARD

Zahra Jaffer - Dillon Consulting Limited

What We Heard

PIC#2 Engagement Feedback

Land Use and Intensification

- Support for mixed-use development over time
- Taller buildings to be located along major corridors and closer to the GO Station
- Provide facilities and amenities required to support additional development (e.g. medical services, rental housing, etc.)



What We Heard

PIC#2 Engagement Feedback

Placemaking and Urban Design

- Integrated and diverse types of gathering spaces needed e.g. new parks and gathering spaces to serve mid and high rise developments
- Preserve existing spaces



What We Heard

PIC#2 Engagement Feedback

Mobility and Access

- Safe and convenient access to the GO Station needed for all users
- Pedestrian safety a key concern along Highway 2 and Bowmanville Ave.
- A connected network of safe walking and cycling facilities and routes are needed throughout the area
- . Traffic calming along recidential etreete





Part 3

PRELIMINARY CONCEPTS FOR BOWMANVILLE WEST

Paddy Kennedy - Dillon Consulting Limited

Land Use and Intensification

Achieve appropriate levels of density to support the Transit Station

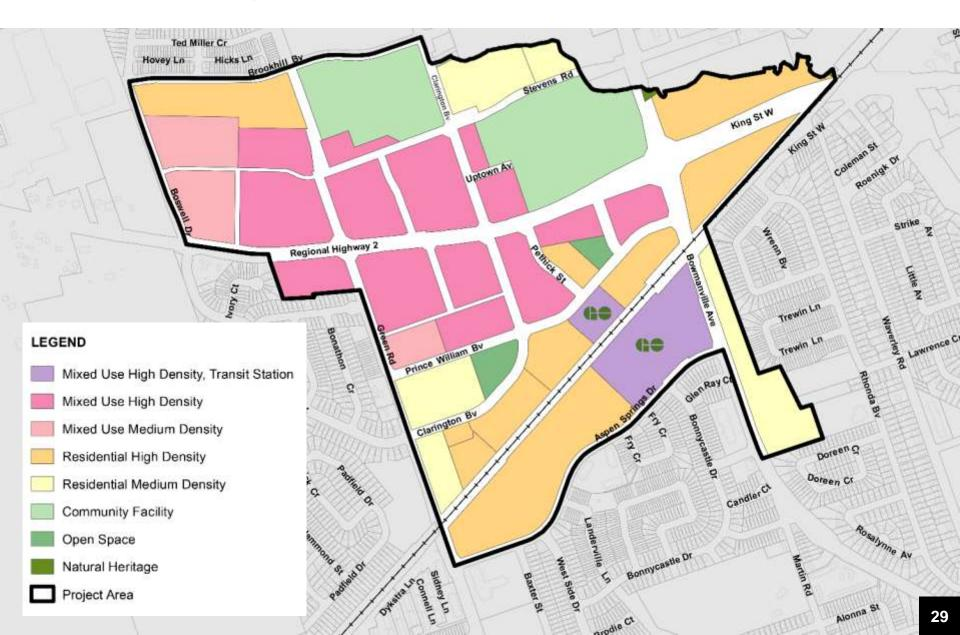








Preliminary Land Use Concept Plan



Building Typologies and Height

Range of heights, focusing taller buildings in strategic areas

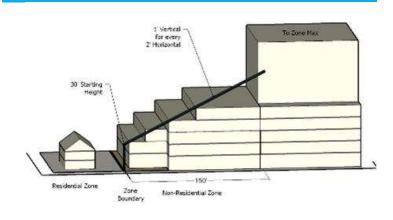
1) Gentle Density







4) Transition Heights Across the Area



Preliminary Building Height Concept Plan



Urban Design and the Public Realm

As the population grows, more gathering and recreation spaces will be needed

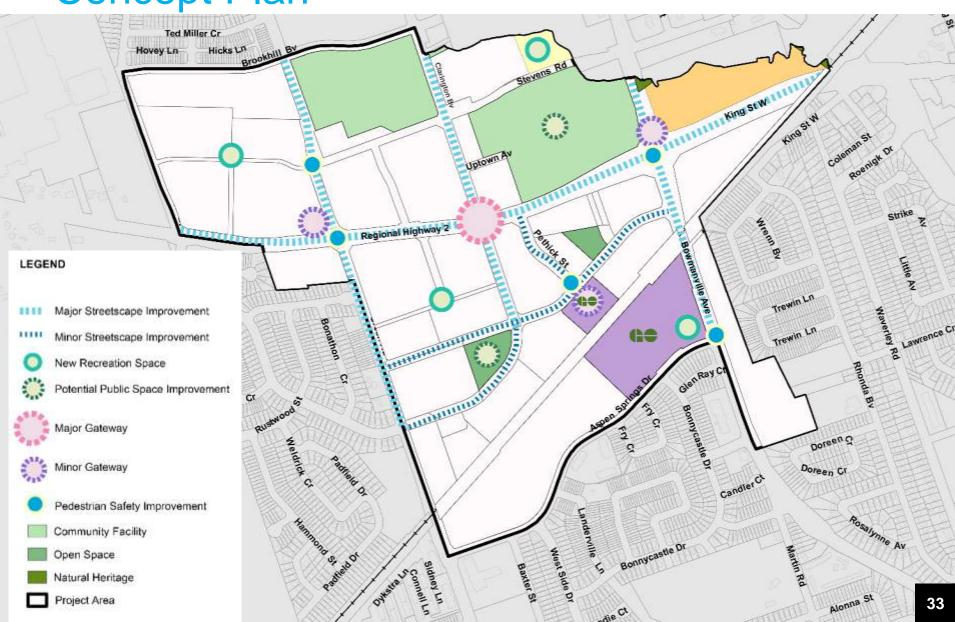








Preliminary Public Realm Design Concept Plan



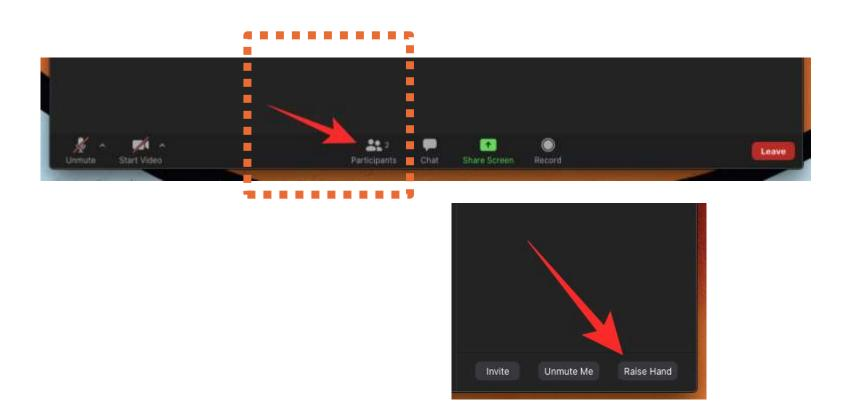


Part 4

Q&A

Paul Wirch – Municipality of Clarington and Paddy Kennedy – Dillon Consulting Limited

Use the 'Raise Hand' function...



...or send us a chat using the option at the bottom of your screen





RETURNING AT 7:45PM

BREAK



BREAKOUT GROUP ACTIVITIES

Key Questions

Land Use & Building Height

- Where does the mix and placement of land uses need to be modified?
- Where should building heights be reconsidered?

Public Realm

- Where else could improvements be made to add or improve open space?
- What features could be included in these open spaces to make them worthwhile?



Part 6

NEXT STEPS

Paul Wirch – Municipality of Clarington

Next Steps on the Project

Bowmanville West Urban Centre



Phase 1: My Bowmanville West



Phase 2:
A Vision for Bowmanville West



Phase 3:
A Plan for Bowmanville West

Project Launch & Existing Conditions Assessment Opportunities & Constraints Analysis, 3D model of Existing Conditions

Phase 1 Reporting & Development of Illustrated Summary Best Practices Review + 3D Model for Redevelopment Opportunities Phase 2 Reporting & Development of Illustrated Summary Draft Updated Plans and Zoning By-Law + Update 3D Model Finalize Updated Plans and Zoning By-Law Phase 3 Reporting & Development of Illustrated Summary

