

Welcome to Public Information Centre #2 Bowmanville East Urban Centre

Secondary Plan Update



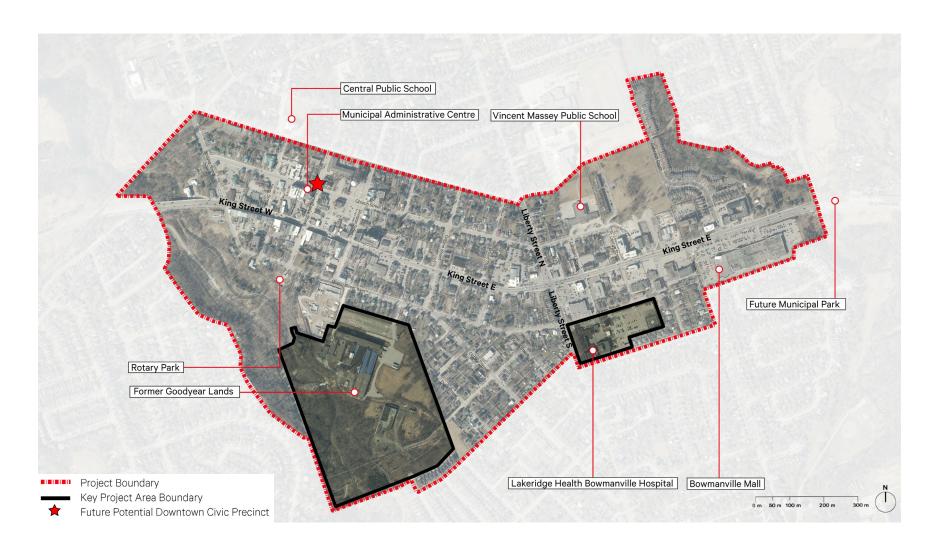


Meeting Agenda

- 6:15 6:25 Welcome and Introductions
- 6:25 6:55 Overview Presentation
 - Existing Conditions
 - Policy Framework
 - Issues and Opportunities
- 6:55 7:00 Introduction to Table Exercise
- 7:00 8:00 Table Exercises and Open House

Project Purpose and Process

Project Area



Project Purpose

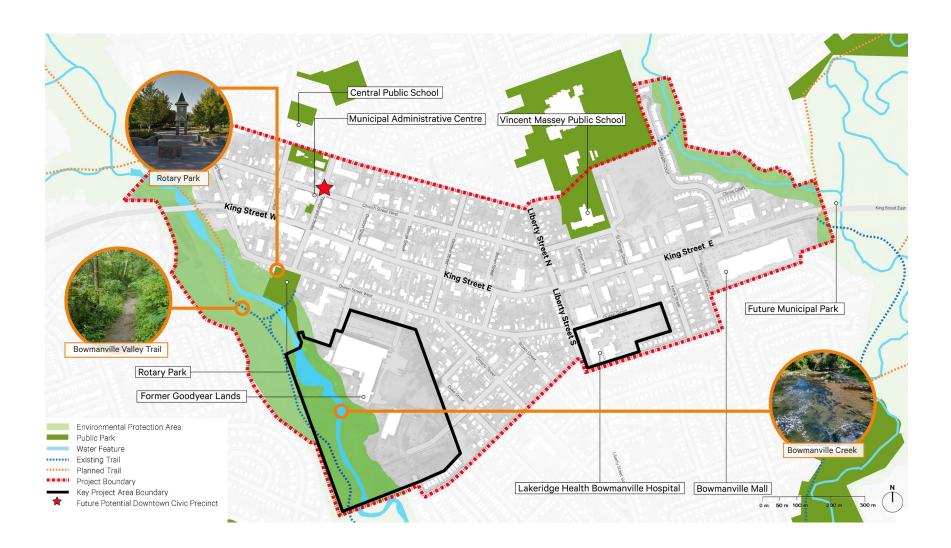


Project Process and Timeline



Existing Conditions

Parks and Natural Areas



Active Transportation Network







Land Use and Built Form



The Historic Downtown



Civic Uses





Auto-Oriented Retail

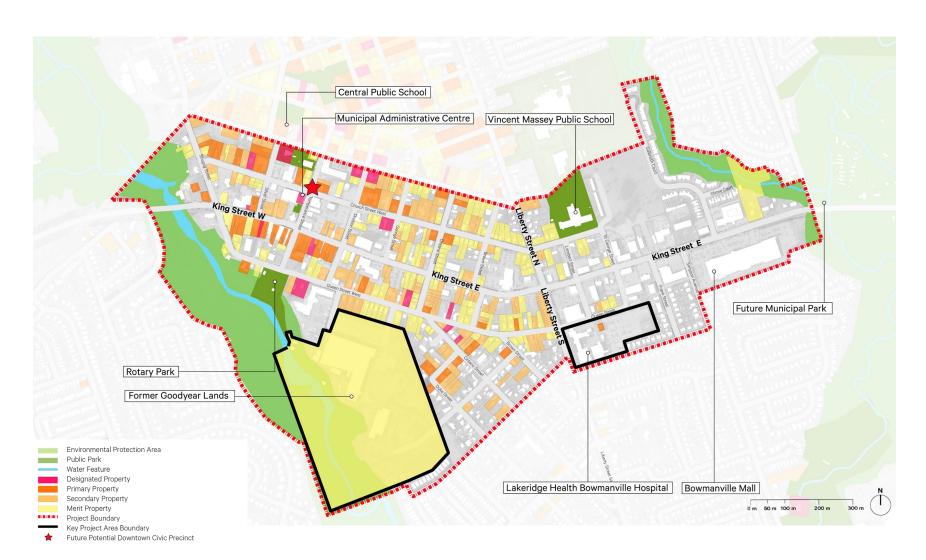


Low-rise Residential



Surface Parking Lots

Heritage Properties



Public Realm Analysis - King Street East

Between Division and George



Policy Framework

Strategic Growth Area and Regional Centre

Growth Plan for the Greater Golden Horseshoe

- Direct intensification to strategic growth areas
- Support the achievement of complete communities
- Identify appropriate types and scale of development

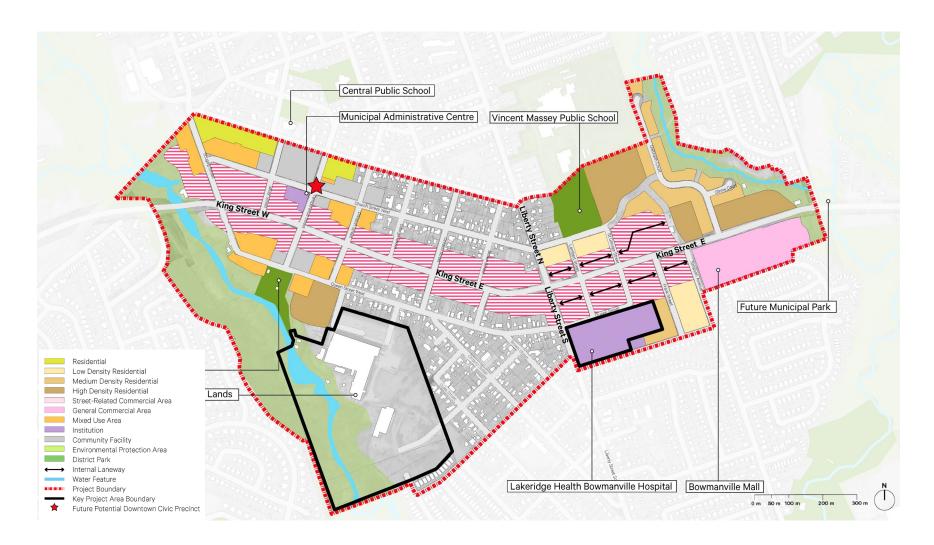
Durham Regional Official Plan

- Regional Centres to be developed as concentrations of urban activity
- Accommodate an overall density target of 75 residential units per gross hectare and a minimum floor space index of 2.5

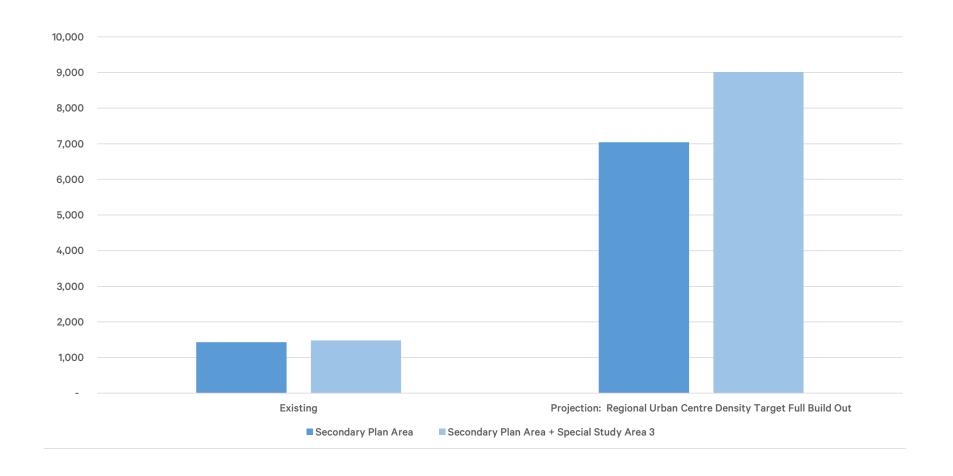
Bowmanville East Urban Centre



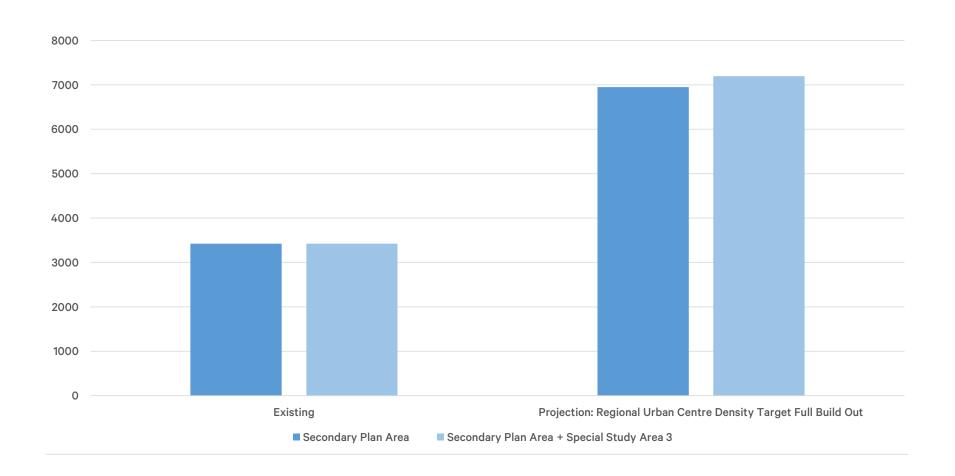
The Current Secondary Plan



Existing and Projected Residential Population



Existing and Projected Jobs



Issues and Opportunities

Results of Public Enagement



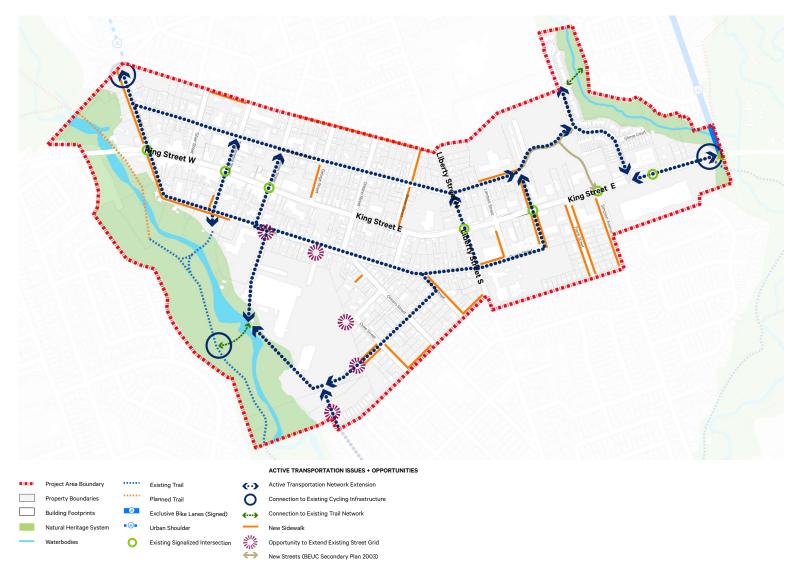
Support For...

- A diverse mix of uses to ensure that Bowmanville East has activity throughout the day and into the evening
- Improved active transportation and pedestrian infrastructure
- Goodyear lands and expansion of Bowmanville Hospital as major catalysts for revitalization
- Taller buildings in discrete locations, as long as they are human-scaled, shadow impacts are considered and heritage buildings are respected

Concern about...

- Traffic impacts that may result from new development, particularly along King Street and Queen Street resulting from Goodyear Lands and hospital expansion
- Amount of parking available within each of the Key Project Areas, with a specific desire for more parking Downtown

Active Transportation



Public Realm



Land Use



Built Form



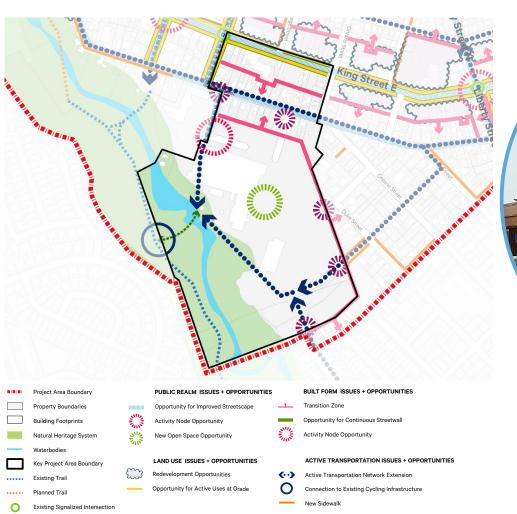
Downtown Civic Precinct







Former Goodyear Lands











Bowmanville Hospital Precinct



Summary

- Clarington needs to accommodate new growth
- Bowmanville East is an area identified for increased growth
- The parks, streets and sidewalks in Bowmanville East need to be designed to accommodate growth
- New growth must be sustainable and affordable
- There are opportunities for redevelopment throughout Bowmanville
 East and specifically in the three Key Project Areas

Next Steps

- May Best Practices Review
- May Prepare Draft Vision and Goals
- June Redevelopment Concept Charrette

Table Exercise

Table Exercise

Existing Conditions

- 1. Do you have any questions about the Phase 1 Report?
- 2. Is there anything else we should consider to inform where and how we grow?

Issues and Opportunities

- 3. Did we get the boundaries right for the key project areas?
- 4. What other areas would be appropriate for redevelopment?

Towards a Vision

5. What means the most to you as we plan for growth in Bowmanville East?

Thank you

For More Information Visit the Project Website:

https://www.clarington.net/ en/do-business/bowmanvilleeast-urban-centresecondary-plan.asp